

## **Briefing Note.**

## <u>Results of Speed Survey - Speed Indicator Device (SpID) at 106 Mitton Road –</u> February 2024

A Speed Survey was undertaken on Mitton Road using a Speed Indicator Device (SpID) located at approximately 106 Mitton Road Whalley from 5<sup>th</sup> to 22<sup>nd</sup> February 2024 (15 days).

The SpID was loaned by Altham Parish Council with whom Whalley Parish Council has an agreement.

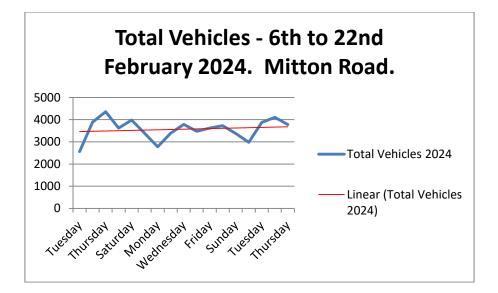
A full report of the data collected by the Device is available but following please find the high-level results, and for comparison, the results for the Survey conducted at the same location from 19<sup>th</sup> March to 29<sup>th</sup> March 2023 (11 days).

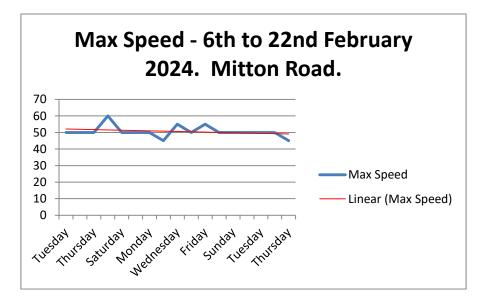
## 2024 Speed Survey

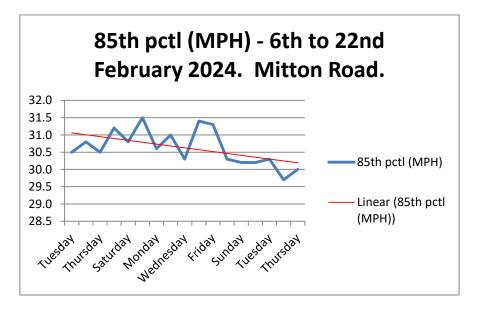
From	<u>To</u>
5 February 2024	22 February 2024
No. of Vehicles	61,544
Ave Daily Vehicles	3620
Max Speed	60
85th Percentile speed	30.6
Average Speed	26.39
Vehicles over speed limit	10318

## 2023 Speed Survey

From	<u>To</u>
19 March 2023	29 March 2023
No. of Vehicles	25,008
Ave Daily Vehicles	2273
Max Speed	50
85th Percentile speed	30.4
Average Speed	26.51
Vehicles over speed limit	not shown







Observations:

- The average number of vehicles per day appears to have increased by 60% when compared to the March 2023 survey: 2023 2,273; 2024 3,620.
- The highest vehicle speed recorded in 2024 was 60mph (50mph in 2023)
- The 85<sup>th</sup> percentile speed in 2024 was 30.6mph (the speed where 85% of vehicles travel at or below) against 30.4mph in 2023, so there has been a very slight increase.
- The average speed of all vehicles has fallen marginally from 26.51mph in 2023 to 26.39mph in 2024.
- 17% of vehicles exceeded the 30 mph speed limit as they passed the Device in 2024 (no figure for 2023).

John S Threlfall Vice Chairman Whalley Parish Coucil.